READING A TOPOGRAPHIC MAP - B*

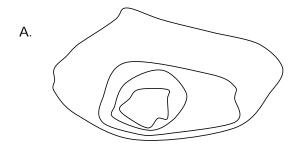
PART 1 Match each image below with the appropriate word description.

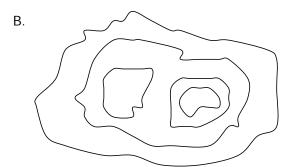
1.____ Gentle slope on all sides.

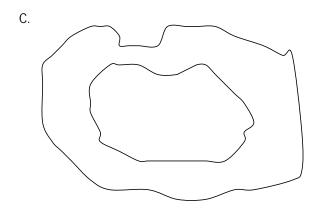
2.____ Round hill with two peaks.

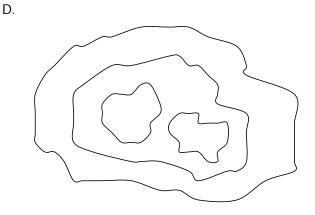
3.____ Steep south side.

4.____Two peaks, with east side higher.





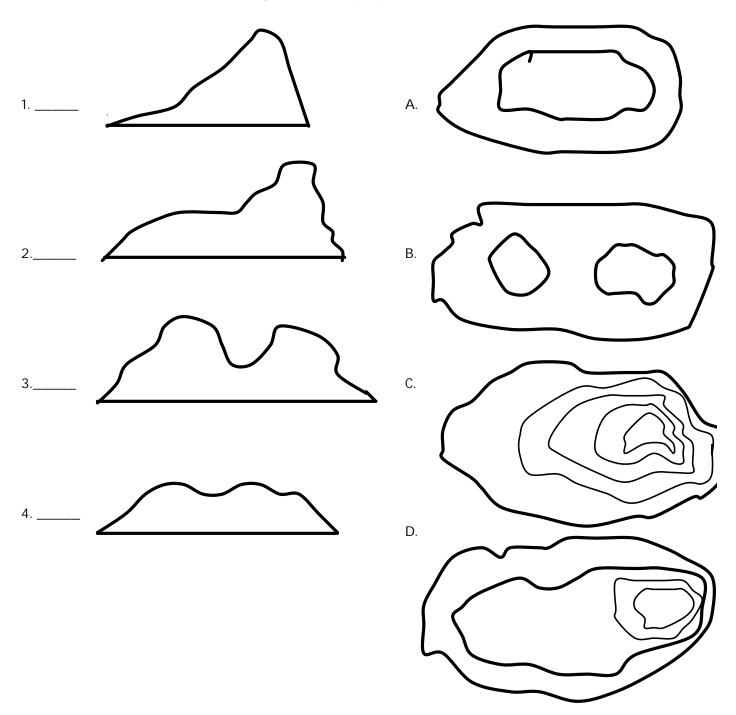




^{*} adapted from *The Language of Maps* – 1983 by Pitman Learning Inc.

READING A TOPOGRAPHIC MAP - B*

PART 2. Match each side view image with the appropriate set of contour lines.



^{*} adapted from *The Language of Maps*, 1983 by Pitman Learning Inc.